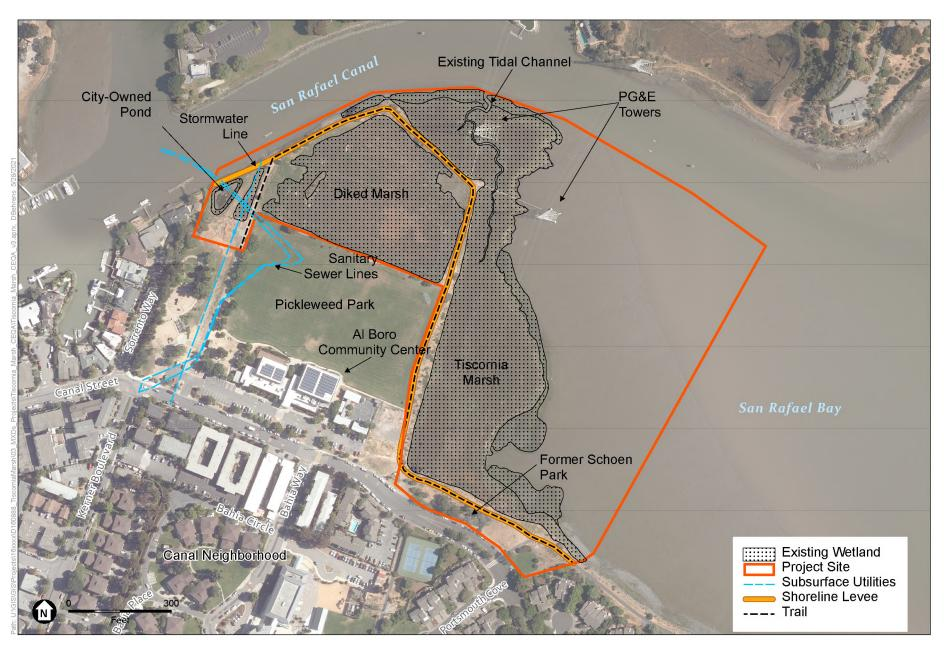


SOURCE: USGS, Esri

Tiscornia Marsh Restoration and Sea Level Rise Adaptation Project - D201600888.01



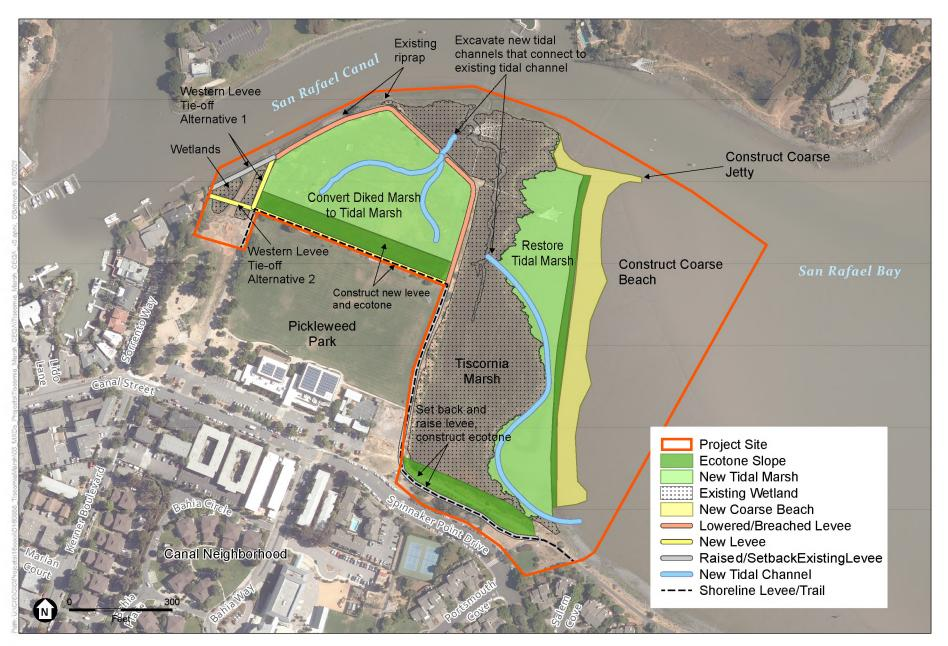
Figure 1 Regional Setting Tiscornia Marsh Restoration and Sea level Rise Adaptation Project



Tiscornia Marsh Restoration and Sea Level Rise Adaptation Project - D201600888.01

## Figure 2 Project Location Existing Conditions Tiscornia Marsh Restoration and Sea level Rise Adaptation Project



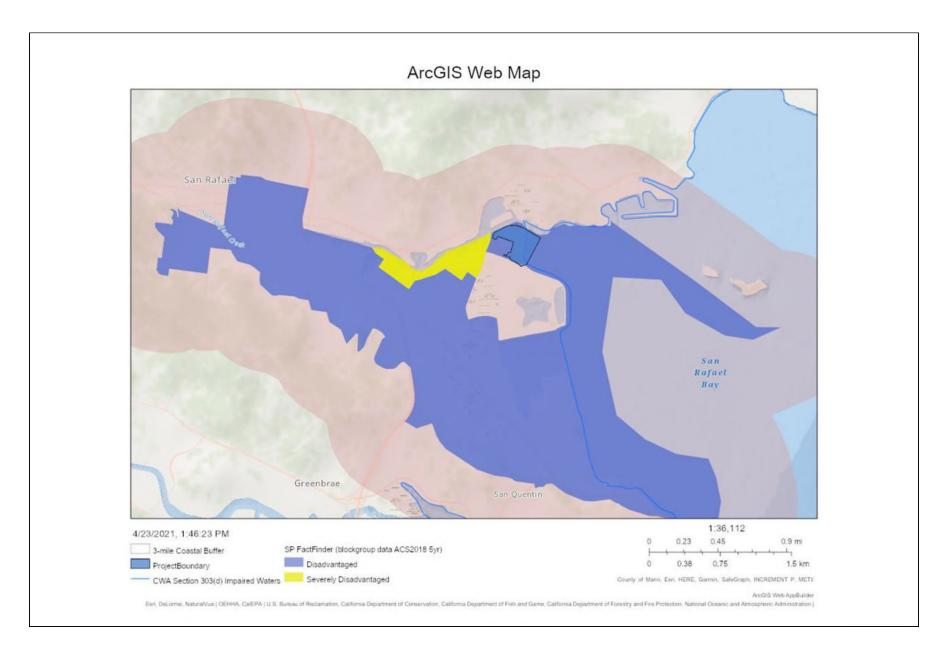


SOURCE: Aerial Imagery: Esri

Tiscornia Marsh Restoration and Sea Level Rise Adaptation Project - D201600888.01

Figure 3 Proposed Project Elements Tiscornia Marsh Restoration and Sea level Rise Adaptation Project





Tiscornia Marsh Restoration and Sea-Level Rise Adaptation Project . D201600888.01 Figure 4 Location of the Project Site Relative to Disadvantaged Communities